PARK PAVING 2018

CONTRACT NUMBER: 8164

INDEX OF SHEETS

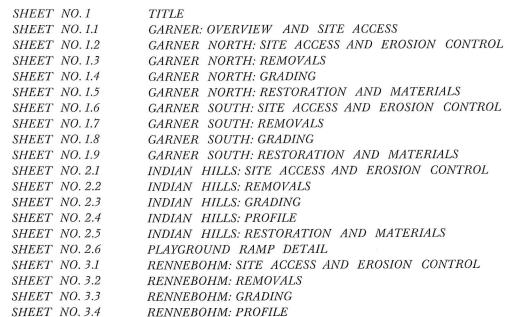
SHEET NO. 3.5

SHEET NO. 4.0

SHEET NO. 4.1

MUNIS NOs: 17495 -51 -130; 17487 -51 -130;


11855-403-172



TYPICAL SECTIONS

TYPICAL SECTIONS

RENNEBOHM: RESTORATION AND MATERIALS



City of Madison Department of Public Works PARKS DIVISION

City-County Building, Suite 104 210 Martin Luther King, Jr. Blvd. PO Box 2987 Madison, WI 53701-2987

play MADISON PARKS



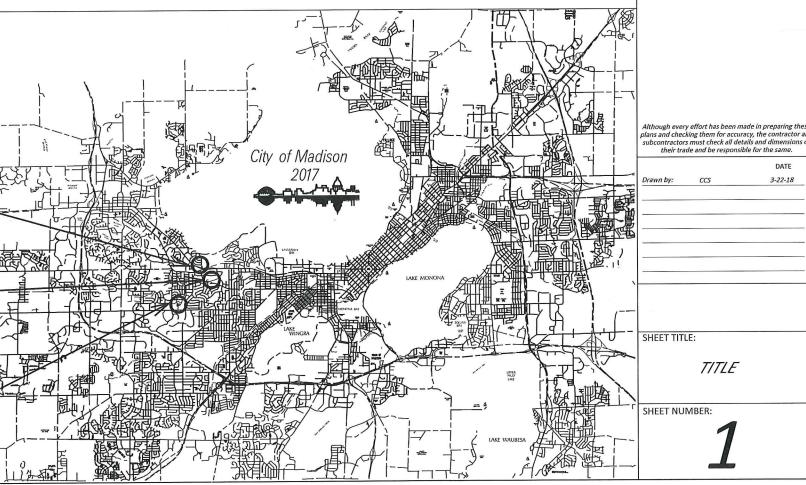
PROJECT:

PARK PAVING 2018

INDIAN HILLS -PARK PATH

RENNEBOHM · PARK PATH

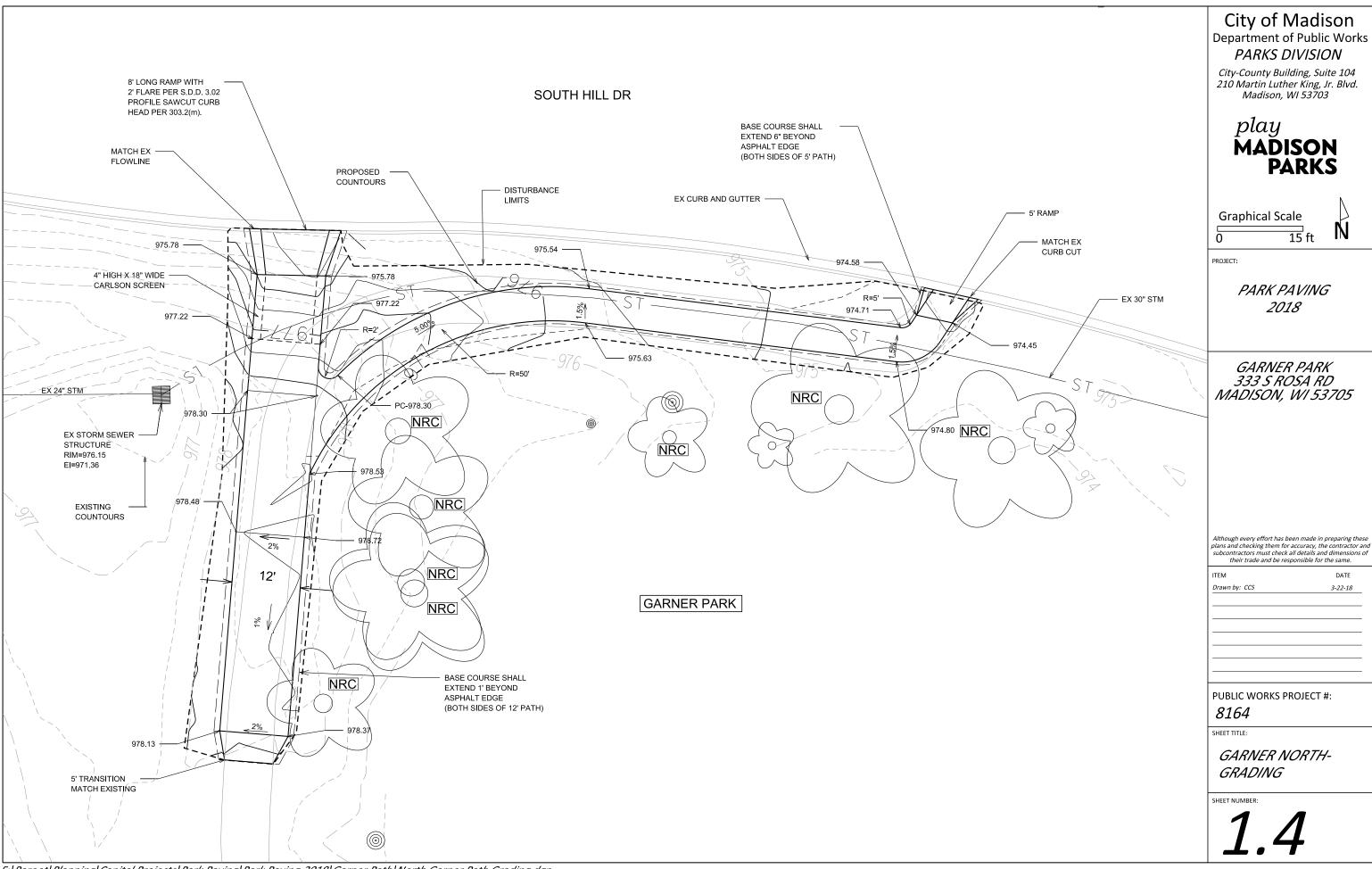
GARNER PARK PATH







City of Madison Department of Public Works **EXISTING ASPHALT REMOVAL** PARKS DIVISION City-County Building, Suite 104 210 Martin Luther King, Jr. Blvd. Madison, WI 53703 REMOVE EXISTING TOPSOIL AND EXCAVATE TO SUBGRADE SOUTH HILL DR play MADISON PARKS ---- SAWCUT **Graphical Scale** 15 ft PROJECT: PARK PAVING 2018 GARNER PARK 333 S ROSA RD MADISON, WI 53705 NRC NRC NRC NRC Although every effort has been made in preparing these plans and checking them for accuracy, the contractor and subcontractors must check all details and dimensions of their trade and be responsible for the same. NRC Drawn by: CCS 3-22-18 **GARNER PARK** NRC NRC PUBLIC WORKS PROJECT #: 8164 SHEET TITLE: GARNER NORTH-**REMOVALS**





City-County Building, Suite 104 210 Martin Luther King, Jr. Blvd. Madison, WI 53703

play MADISON PARKS

PARK PAVING 2018

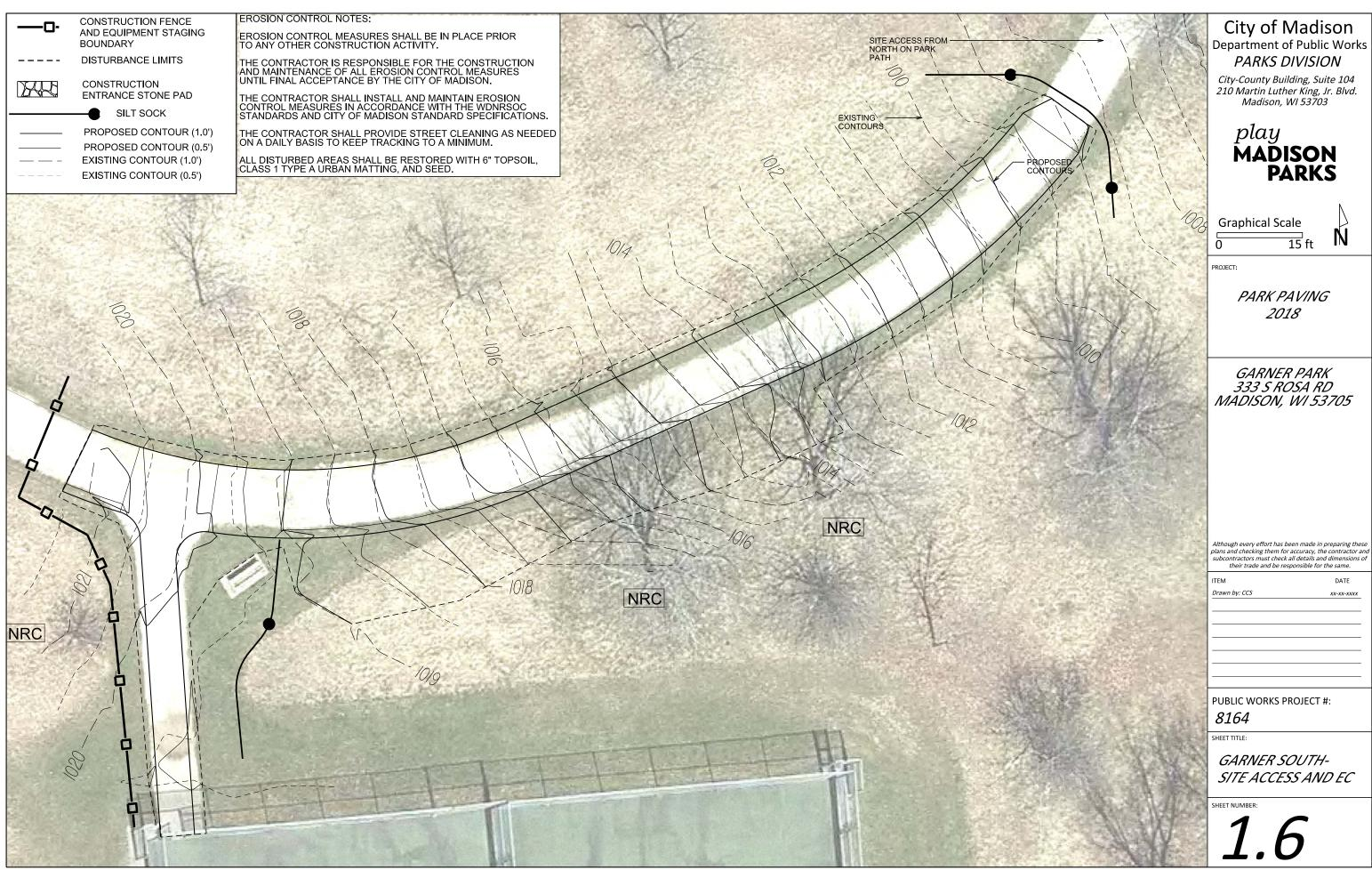
GARNER PARK 333 S ROSA RD MADISON, WI 53705

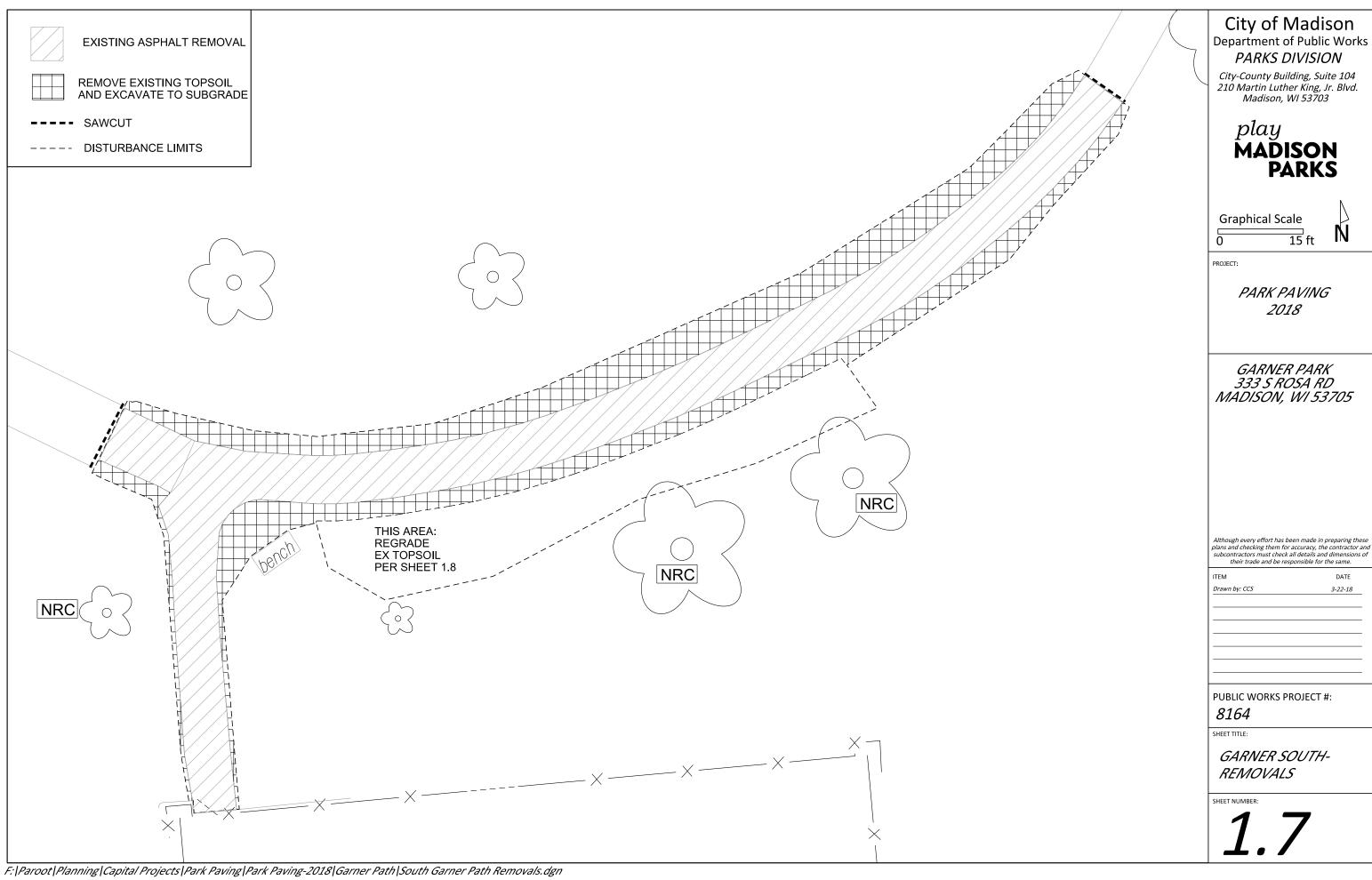
Although every effort has been made in preparing these plans and checking them for accuracy, the contractor and subcontractors must check all details and dimensions of their trade and be responsible for the same.

3-22-18

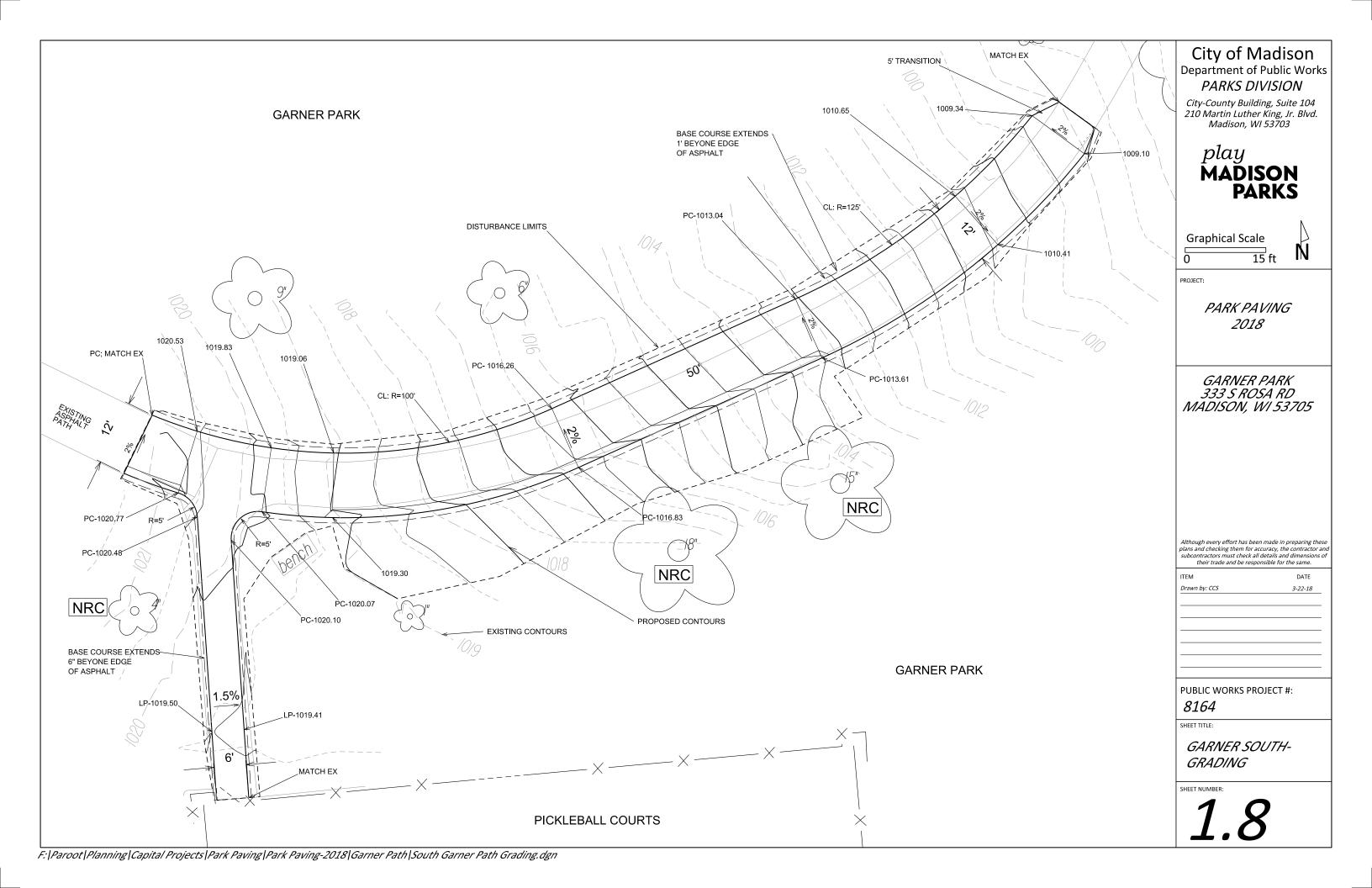
PUBLIC WORKS PROJECT #:

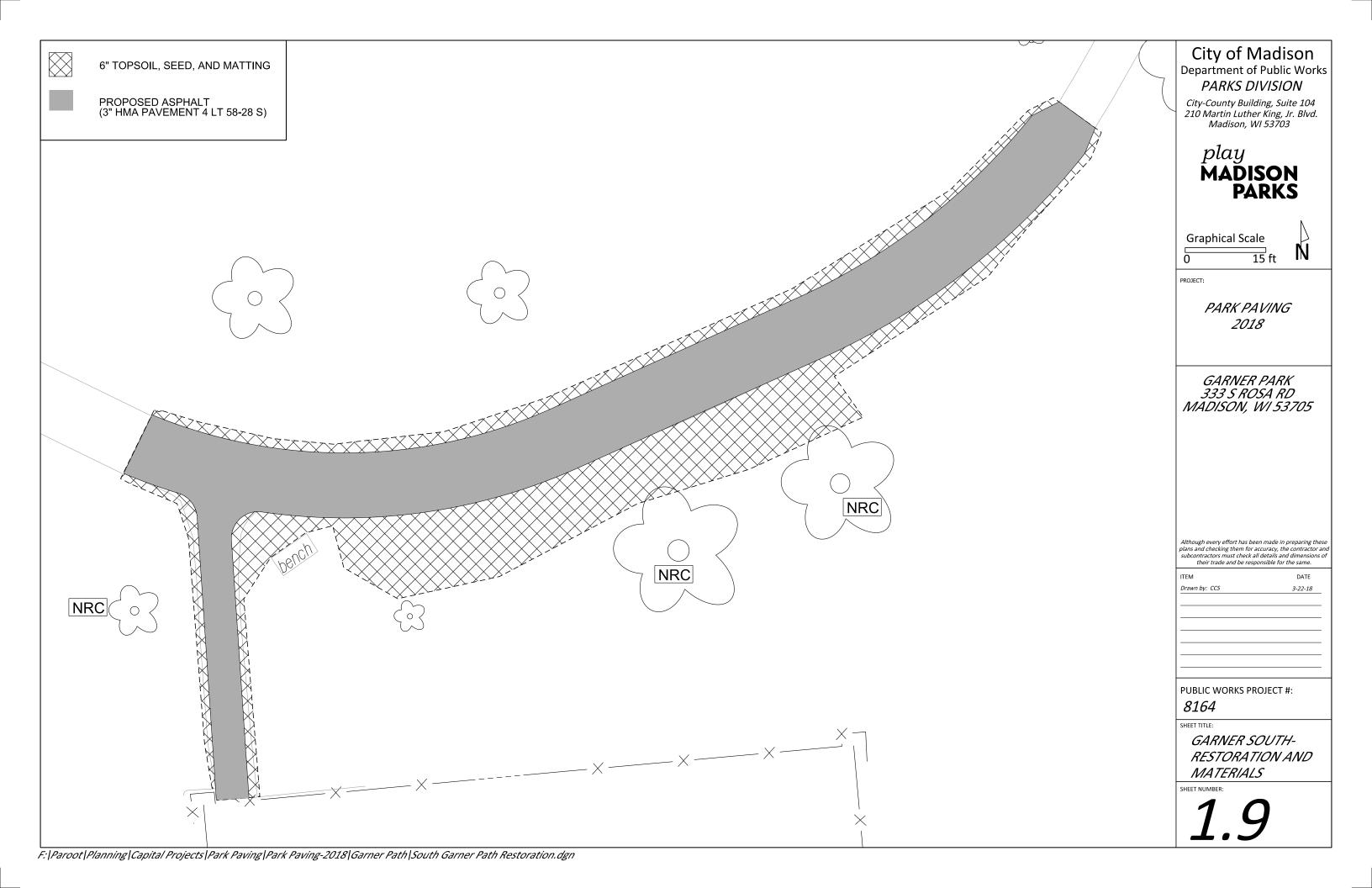
GARNER NORTH-RESTORATION AND

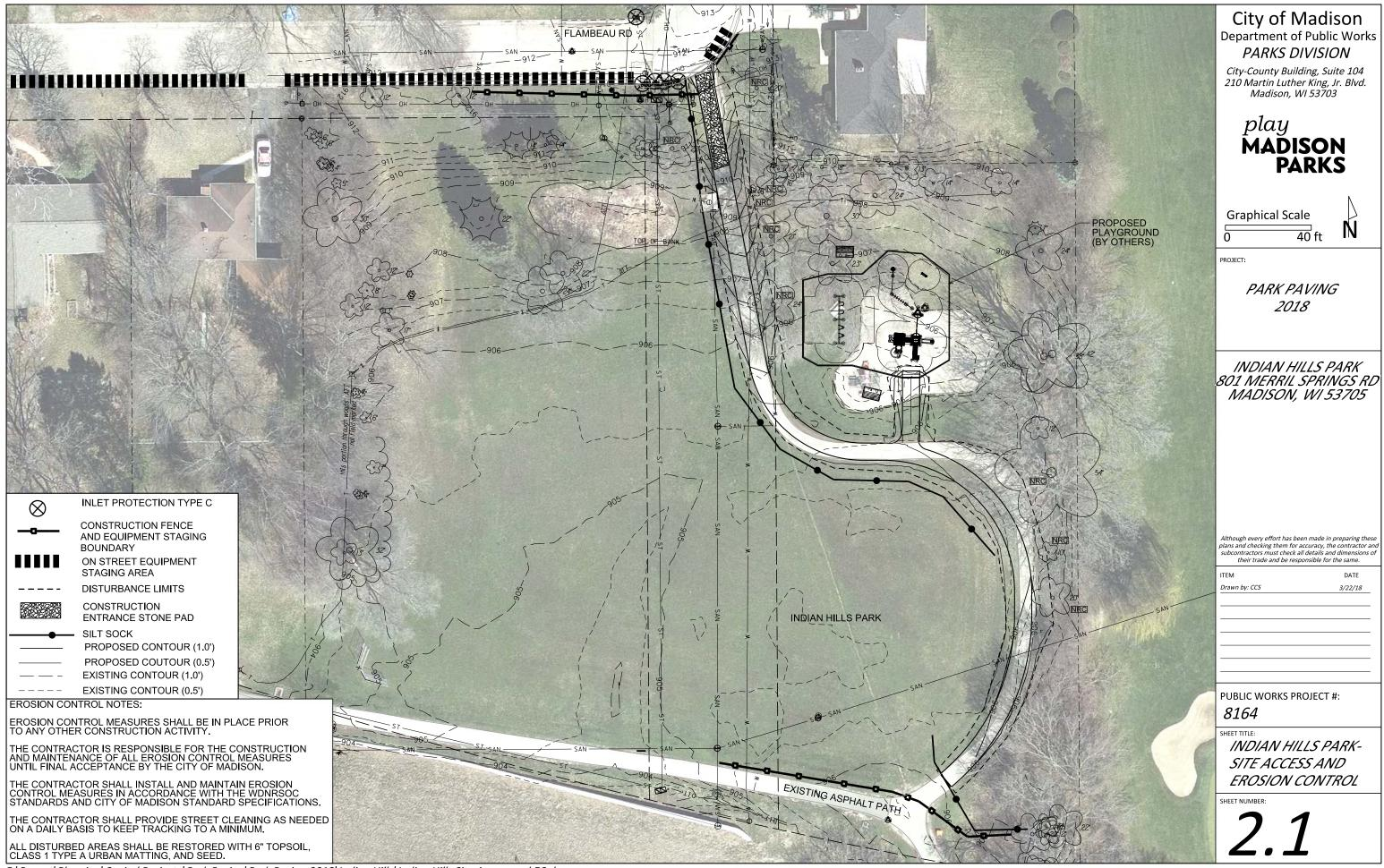


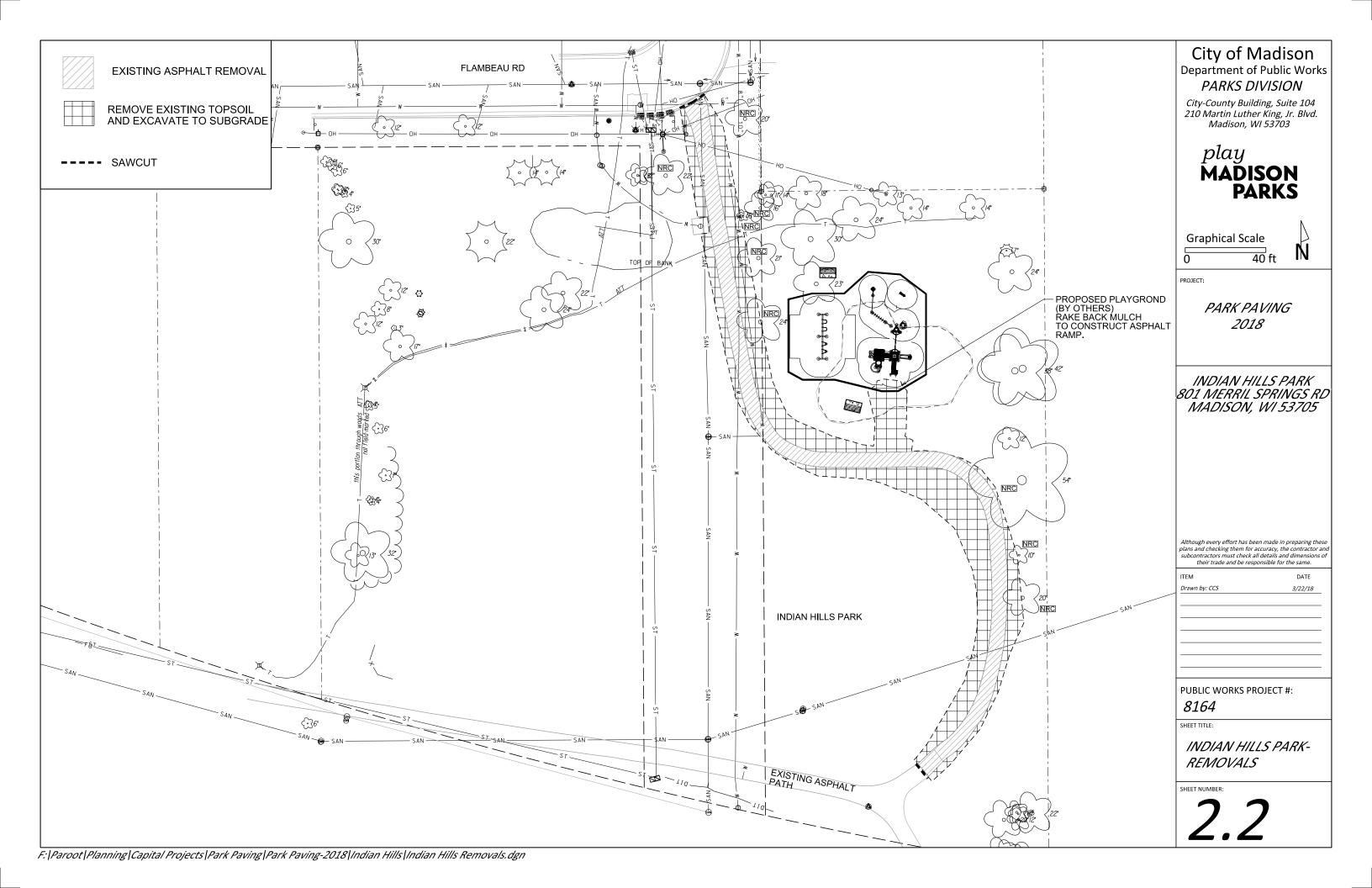


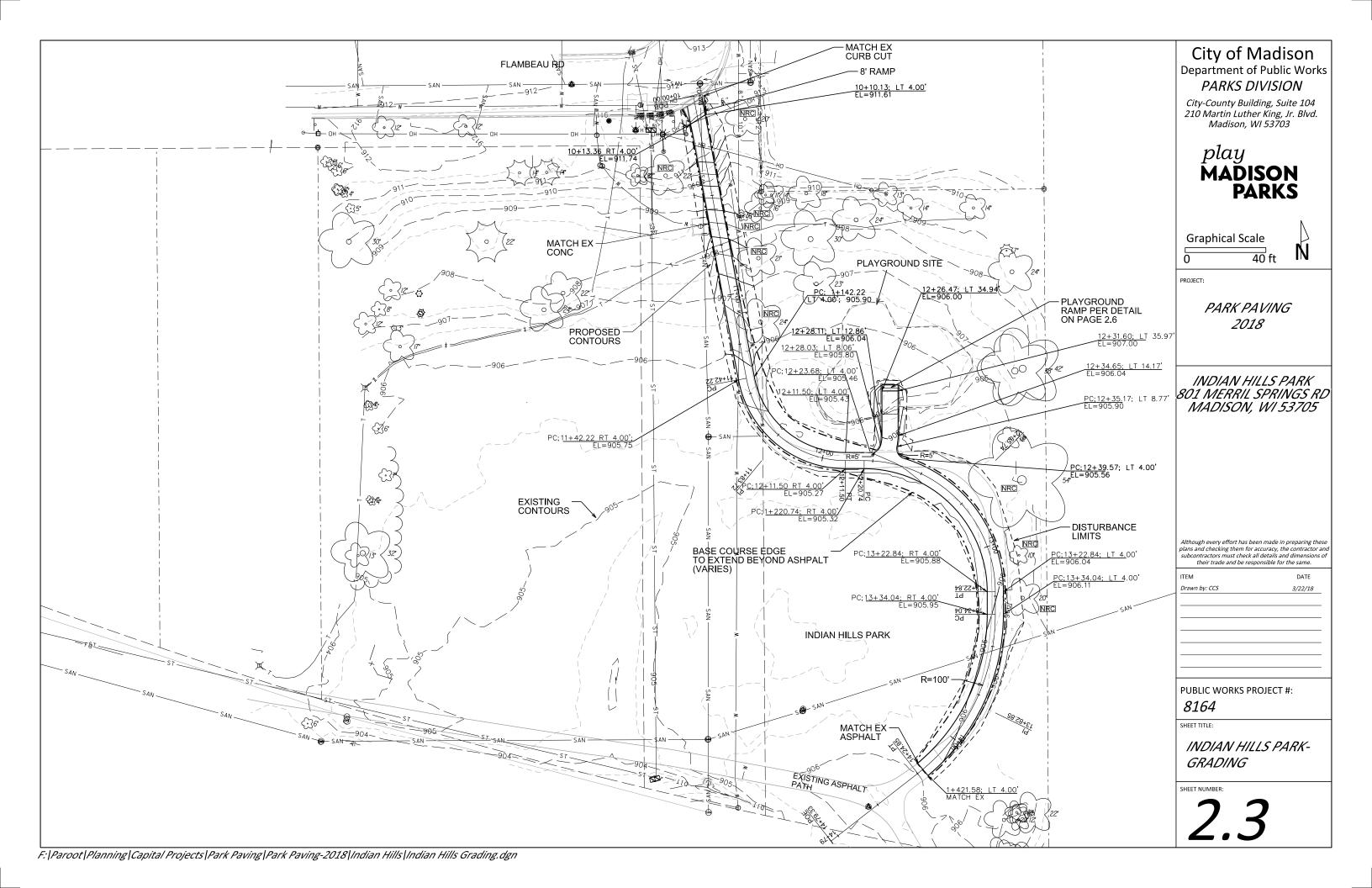
3-22-18

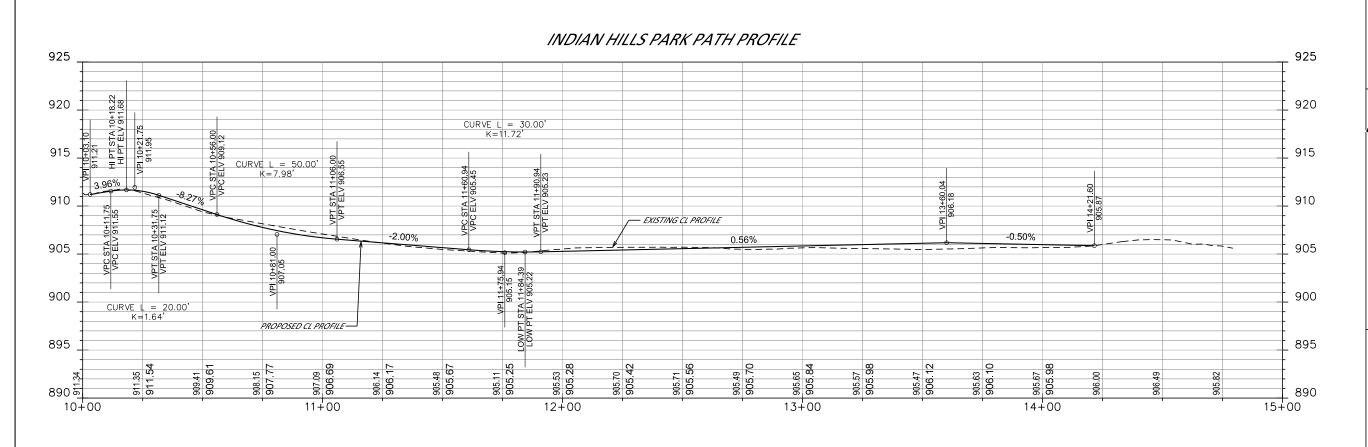












City-County Building, Suite 104 210 Martin Luther King, Jr. Blvd. Madison, WI 53703

play MADISON PARKS

Graphical Scale
0 40 ft

PROJECT:

PARK PAVING 2018

INDIAN HILLS PARK 801 MERRIL SPRINGS RD MADISON, WI 53705

Although every effort has been made in preparing these plans and checking them for accuracy, the contractor and subcontractors must check all details and dimensions of their trade and be responsible for the same.

ITEM DATE
Drawn by: CCS 3-22-2018

PUBLIC WORKS PROJECT #: 8164

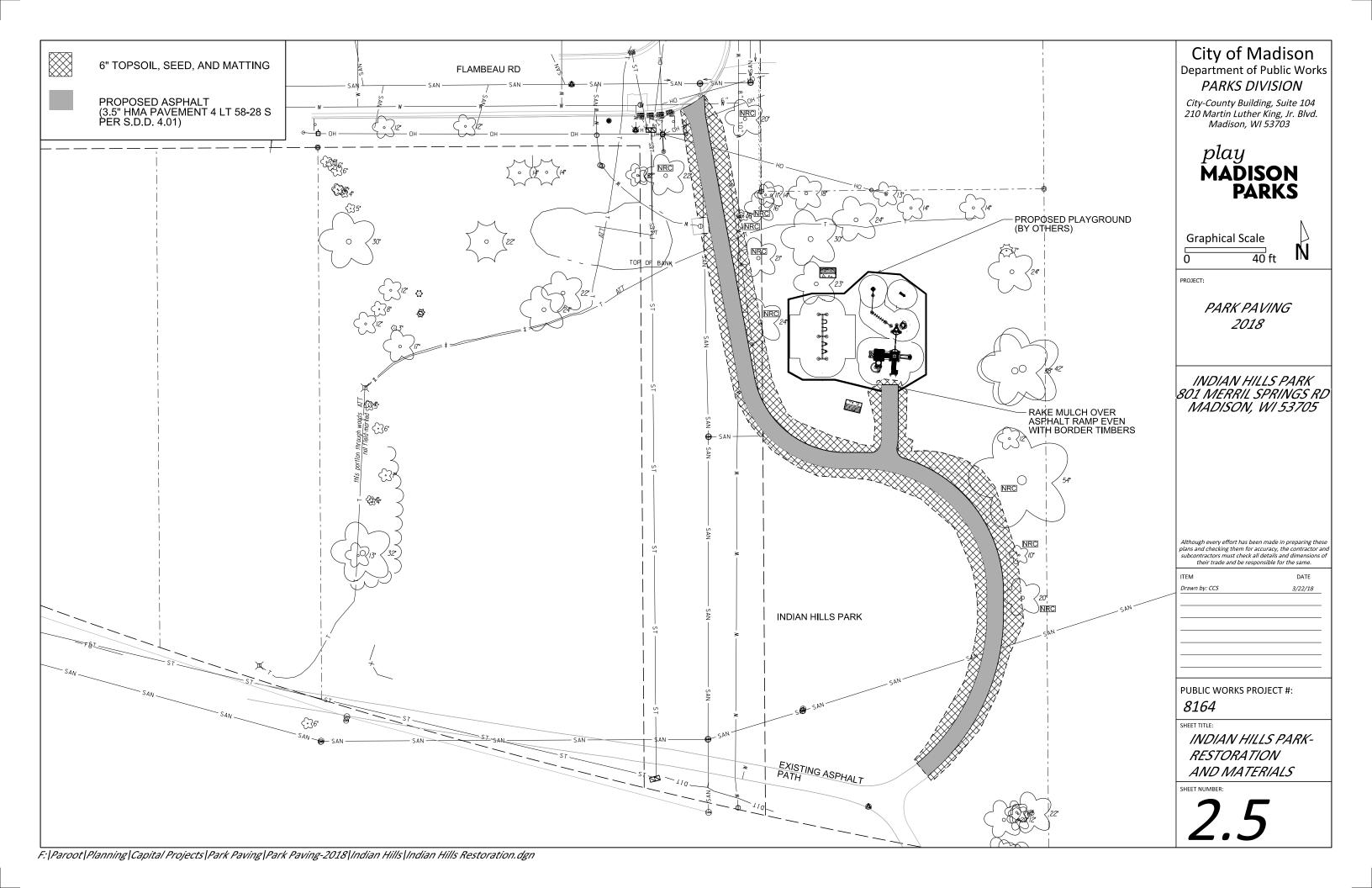
01

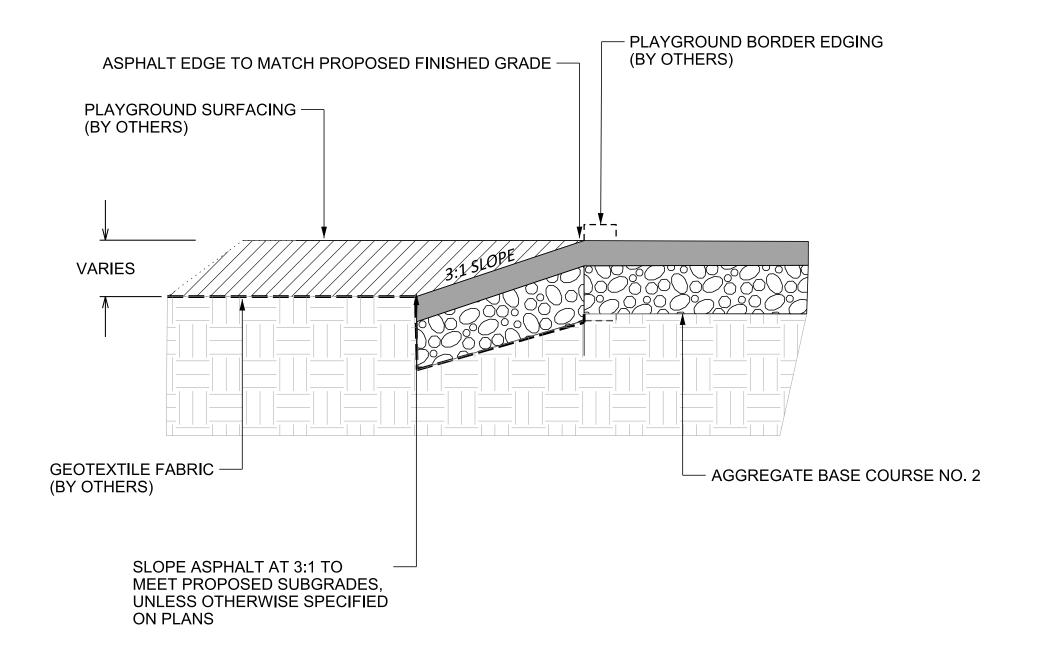
SHEET TITLE:

INDIAN HILLS PARK-PROFILE

SHEET NUMBI

2.4





City-County Building, Suite 104 210 Martin Luther King, Jr. Blvd. Madison, WI 53703

play
MADISON
PARKS

PROJECT:

PARK PAVING 2018

INDIAN HILLS PARK 801 MERRIL SPRINGS RD MADISON, WI 53705

Although every effort has been made in preparing these plans and checking them for accuracy, the contractor and subcontractors must check all details and dimensions of their trade and be responsible for the same.

DATE
Drawn by: CCS 3-22-2018

PUBLIC WORKS PROJECT #:

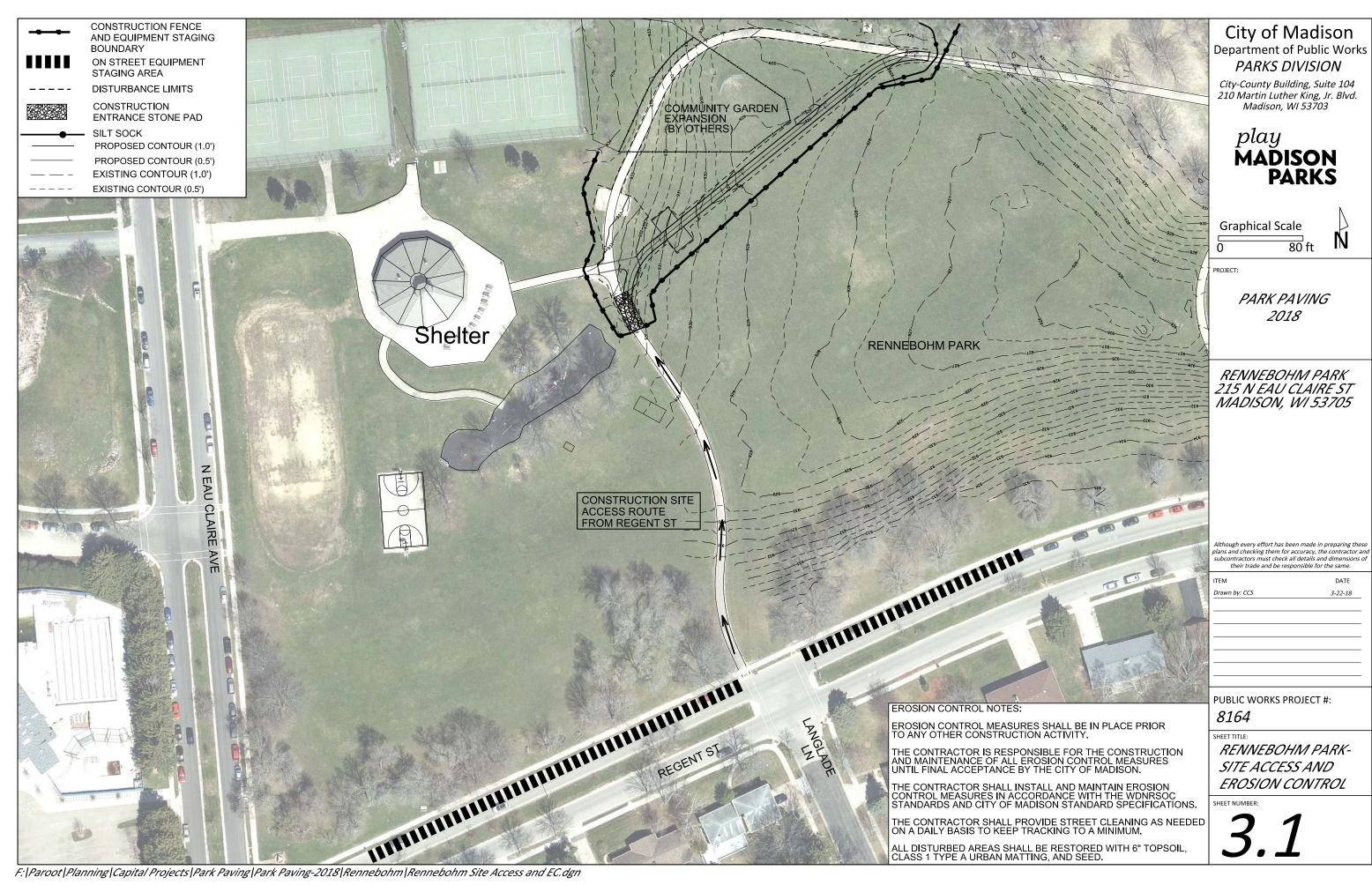
8164

SHEET TITLE:

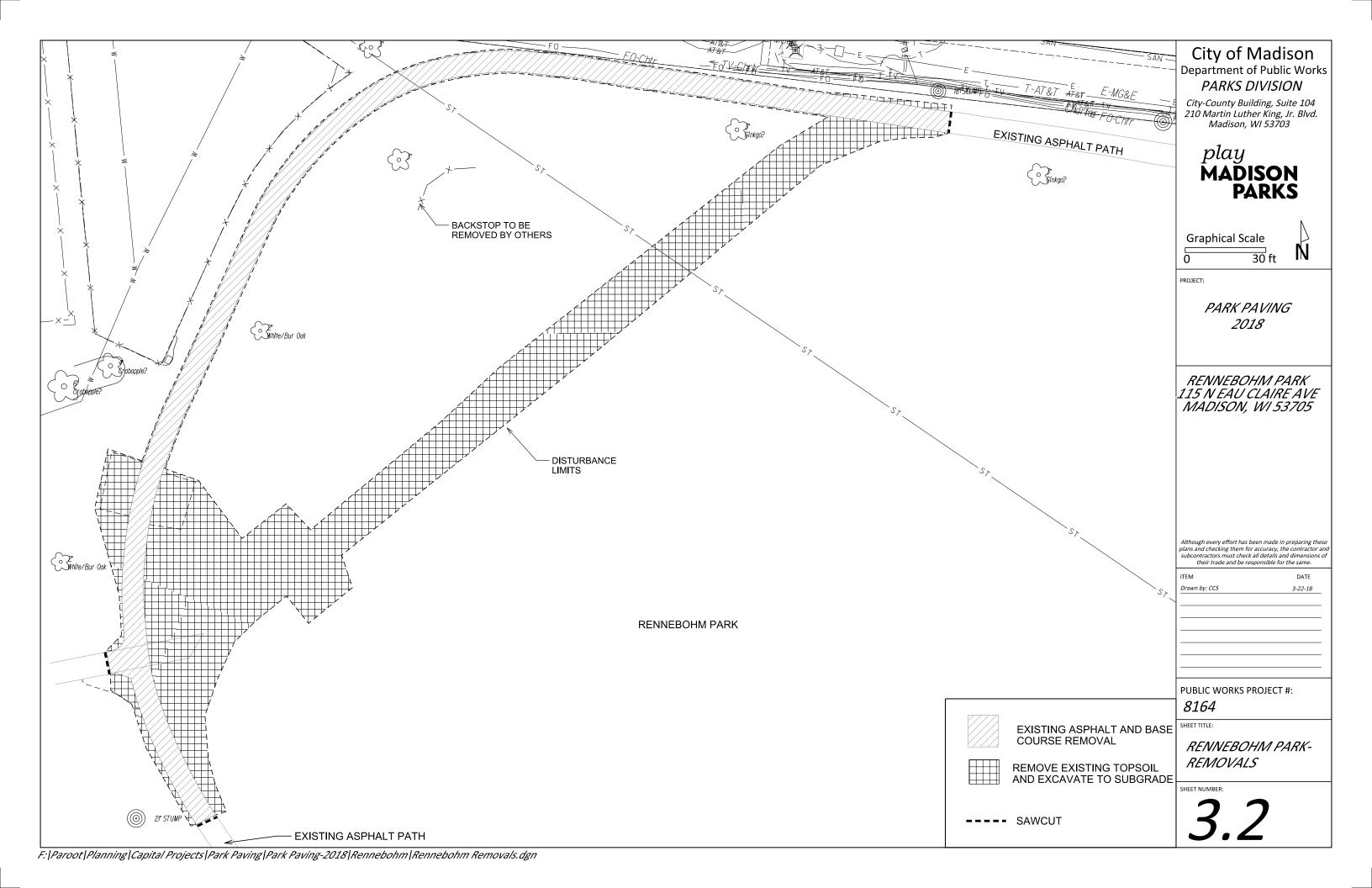
PLAYGROUND RAMP DETAIL

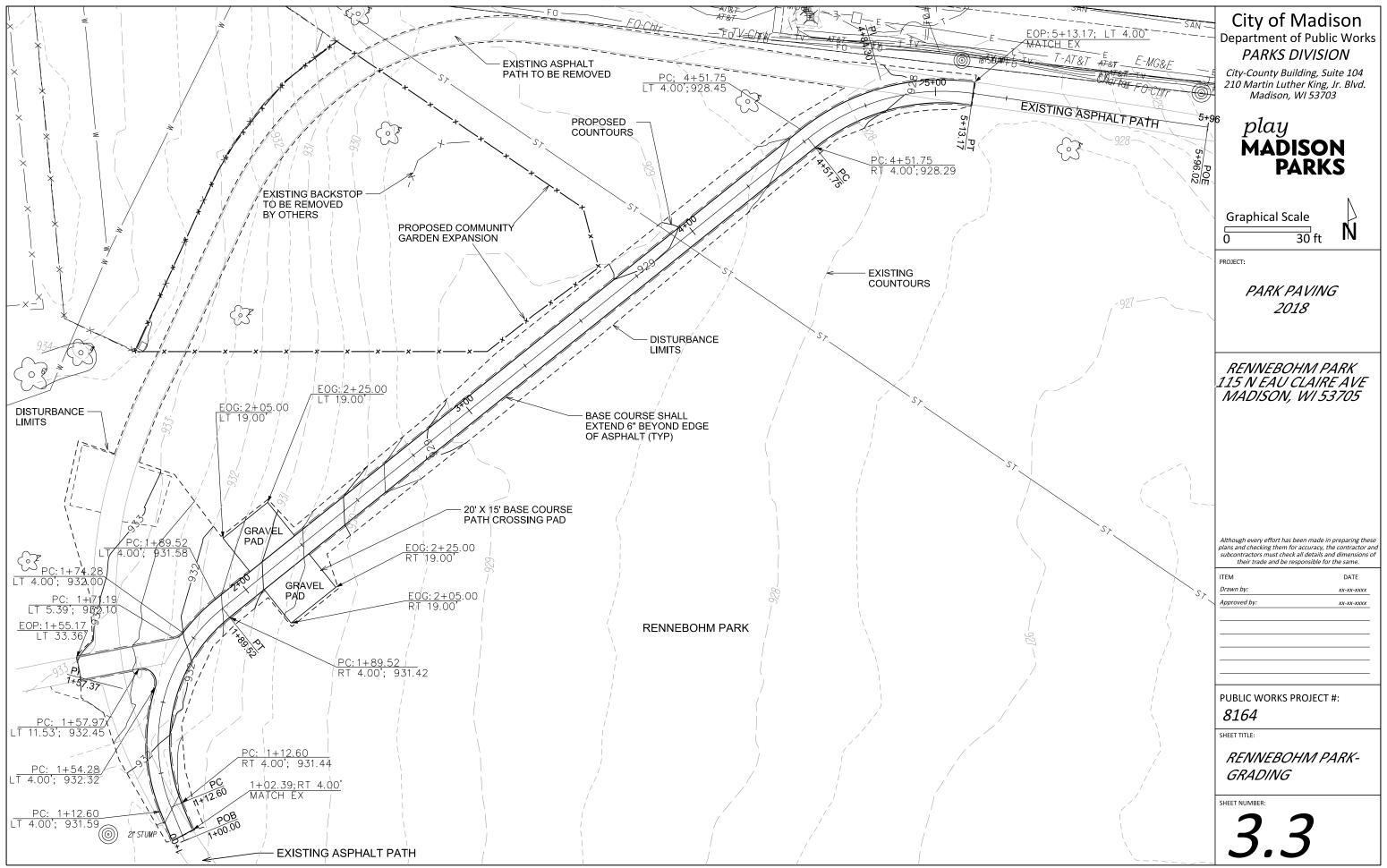
SHEET NUMBE

2.6



F: |Paroot | Planning | Capital Projects | Park Paving | Park Paving - 2018 | Rennebohm | Rennebohm Site Access and EC.dgn





RENNEBOHM PARK PATH PROFILE 945 945 940 940 935 935 CURVE L = 50.00' 258 K=14.60' 42 - PROPOSED PATH CL PROFILE /PI 5+13 17 927 76 2.18% -2.75% EXISTING GROUND 930 930 0.68% -1.00% OW PT STA 3+15.13 LOW PT ELV 928.60 925 925 920 920 915 915 910 6+00 1+'00 2+'00 3+'00 4+'00 5+00

City of Madison Department of Public Works PARKS DIVISION

City-County Building, Suite 104 210 Martin Luther King, Jr. Blvd. Madison, WI 53703

play MADISON PARKS

Graphical Scale

) 40 ft

PROJECT:

PARK PAVING 2018

RENNEBOHM PARK 115 N EAU CLAIRE AVE MADISON, WI 53705

Although every effort has been made in preparing these plans and checking them for accuracy, the contractor and subcontractors must check all details and dimensions of their trade and be responsible for the same.

DATE

Drawn by: CCS

3-22-2018

PUBLIC WORKS PROJECT #: 8164

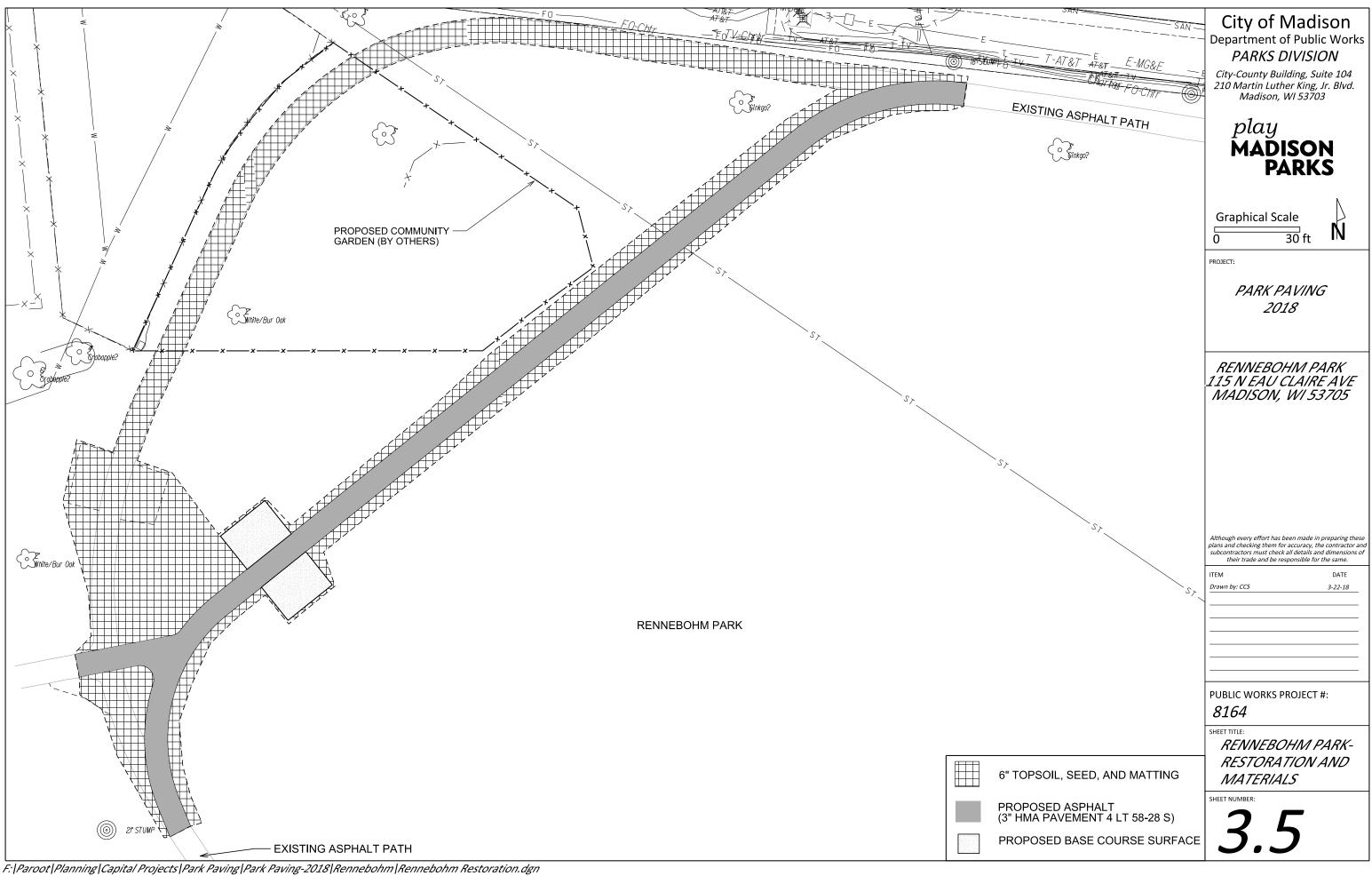
| 010

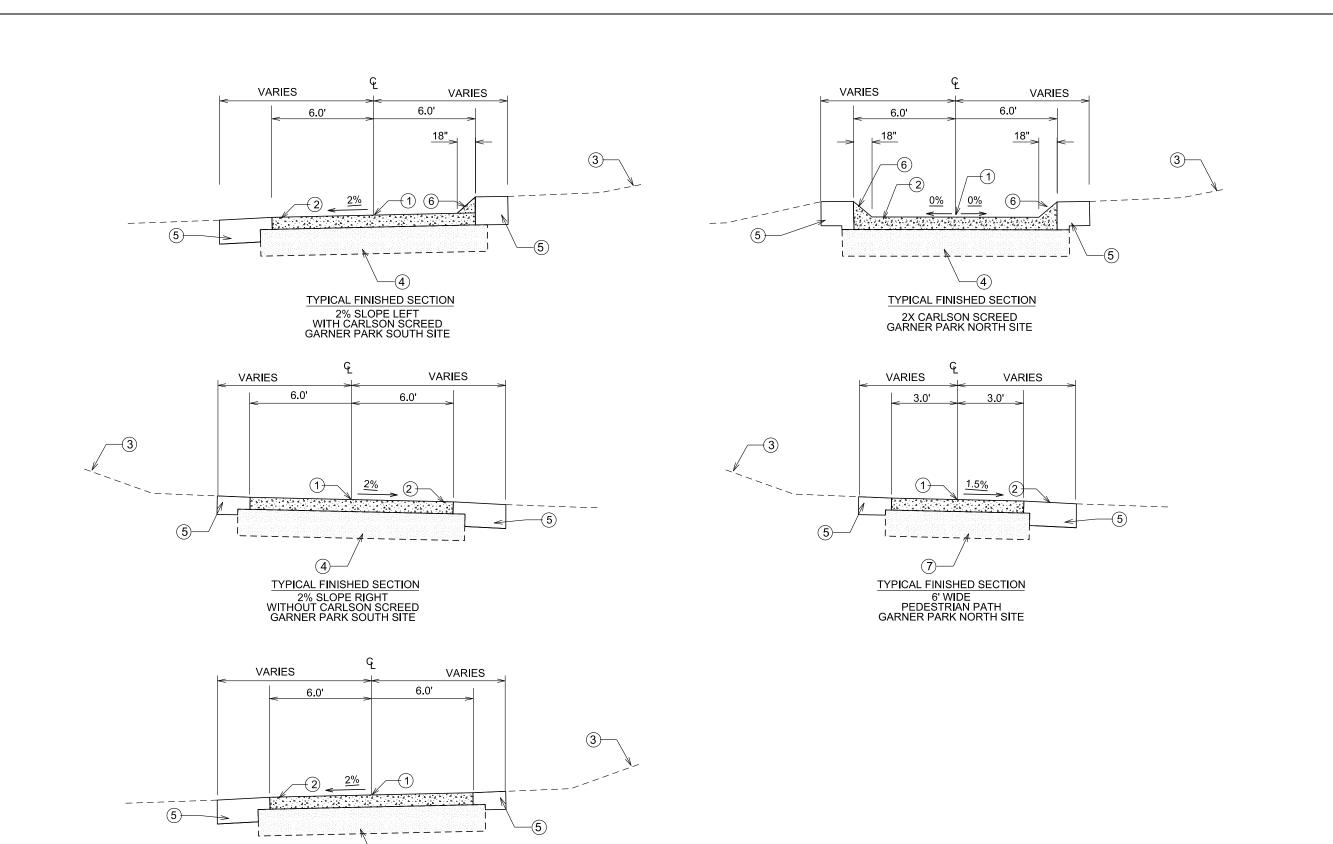
SHEET TITLE:

RENNEBOHM PARK-PROFILE

SHEET NUMBE

3.4





- 1) POINT REFERRED TO ON PROFILE
- 2 3" HMA 4 LT 58-28 S ASPHALT PAVEMENT
- 3 EXISTING GROUND
- 4 9" CRUSED AGGREGATE BASE COURSE (EXTEND 1' BEYOND ASPHALT)
- (5)6" TOPSOIL
- (6) 18" WIDE X 4" TALL CARLSON SCREED EDGE OF PAVEMENT
- (7)9" CRUSED AGGREGATE BASE COURSE (EXTEND 6" BEYOND ASPHALT)

City-County Building, Suite 104 210 Martin Luther King, Jr. Blvd. Madison, WI 53703

play
MADISON
PARKS

PROJECT:

PARK PAVING 2018

Although every effort has been made in preparing these plans and checking them for accuracy, the contractor and subcontractors must check all details and dimensions of their trade and be responsible for the same.

ITEM	DATE
Drawn by: CCS	3-22-2018

PUBLIC WORKS PROJECT #:

8164

SHEET TITLE:

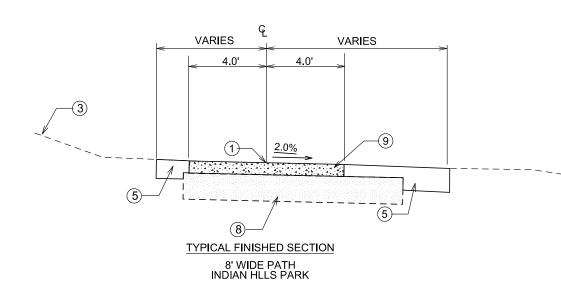
TYPICAL SECTIONS

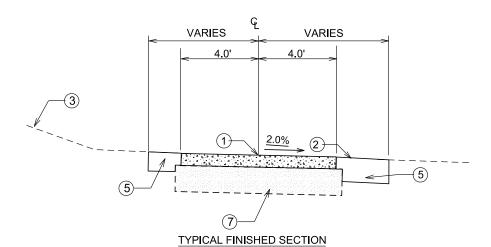
SHEET NUMBE

4.0

TYPICAL FINISHED SECTION

2% SLOPE RIGHT WITHOUT CARLSON SCREED GARNER PARK SOUTH SITE





8' WIDE PATH RENNEBOHM PARK

1) POINT REFERRED TO ON PROFILE
2) 3" HMA 4 LT 58-28 S ASPHALT PAVEMENT
3) EXISTING GROUND
4) 9" CRUSED AGGREGATE BASE COURSE (EXTEND 1' BEYOND ASPHALT)

(5)6" TOPSOIL

(6) 18" WIDE X 4" TALL CARLSON SCREED EDGE OF PAVEMENT

(7)9" CRUSED AGGREGATE BASE COURSE (EXTEND 6" BEYOND ASPHALT)

8 10" CRUSED AGGREGATE BASE COURSE (EXTEND BEYOND ASPHALT PER GRADING PLAN)

(9) 3.5" HMA 4 LT 58-28 S ASPHALT PAVEMENT

City of Madison Department of Public Works **PARKS DIVISION**

City-County Building, Suite 104 210 Martin Luther King, Jr. Blvd. Madison, WI 53703

play MADISON PARKS

PROJECT:

PARK PAVING 2018

Although every effort has been made in preparing these plans and checking them for accuracy, the contractor and subcontractors must check all details and dimensions of their trade and be responsible for the same.

ITEM	DATE
Drawn by: CCS	3-22-2018

PUBLIC WORKS PROJECT #:

8164

SHEET TITLE:

TYPICAL SECTIONS